

### Disclaimer



This document is for information purposes only. It is not a prospectus, disclosure document or offering document under Australian law or under any other law and does not constitute an offer or invitation to apply for securities. In particular, this document is not an offer of securities for subscription or sale in the United States of America or any other jurisdiction in which such an offer or solicitation is not authorized or to any other person to whom it is unlawful to make such an offer or solicitation.

The information in this document is an overview and does not contain all the information necessary to make an investment decision. To the extent permitted by law, no representation or warranty, express or implied, is made as to the accuracy, adequacy or reliability of any statements, estimates or opinions or other information contained in this document, any of which may change without notice.

Neither Winchester Energy Limited (Winchester) nor any other person warrants the future performance of Winchester or any return on any investment made in Winchester. Some of the information contained in this document constitutes forward-looking statements that are subject to various risks and uncertainties, not all of which may be disclosed. These statements discuss future objectives or expectations concerning results of operations or financial condition or provide other forward looking information. Winchester's actual results, performances or achievements could be significantly different from the results or objectives expressed in, or implied by, those forward-looking statements.

Prospective investors should make their own independent evaluation of an investment in any securities. The material contained in this document does not take into account the investment objectives, financial situation or particular needs of any individual investor.

Winchester does not make any recommendation to investors regarding the suitability of any securities and the recipient must make its own assessment and/or seek independent advice on financial, legal, tax and other matters, including the merits and risks involved, before making any investments.

The estimated petroleum reserves and resources referred to in this presentation were first announced to the ASX on 16 March 2021.

The estimated quantities of petroleum that may potentially be recovered by the application of future exploration and development project(s) relate to undiscovered accumulations. These estimates have both an associated risk of discovery and a risk of development. Further exploration appraisal and evaluation is required to determine the existence of a significant quantity of potentially moveable hydrocarbons. The Company confirms that it is not aware of any new information or data that in its opinion materially affects the information included in the relevant market announcement and that all the material assumptions and technical parameters underpinning the estimates in the relevant market announcement continue to apply and have not materially changed.

#### COMPETENT PERSON'S STATEMENT

The information in this document relating to petroleum resources and exploration results is based on information compiled by Mr Laurence Roe. Mr Roe has a BSc in Geophysics from the University of Adelaide and has over 40 years experience in the technical, commercial and managerial aspects of the oil and gas industry. Mr. Roe has consented in writing to the inclusion of the information stated in the form and context in which it appears.

The Contingent and Prospective Resources estimates in this report have been compiled by Kurt Mire, P.E. of Mire Petroleum Consultants from information provided by Winchester Energy. Mr Mire is a registered professional Engineer in the State of Texas and has over 30 years' experience in petroleum engineering. These Contingent and Prospective Resource estimates and their associated calculations may be subject to revision if amendments to mapping or other factors necessitate such revision.

Gas quantities are converted to boe (barrels of oil equivalent) using 6,000 cubic feet of gas per barrel. Quoted estimates are rounded to the nearest barrel.

All references to currency are in US\$, unless stated otherwise.

### Winchester Energy Limited



### **Summary**

- Established US oil and gas explorer and producer
- Listed on ASX in 2014 (ASX Code: "WEL")
- Operations office in Houston, Texas
- Corporate office in Perth, Western Australia
- Winchester operates 18,856 net acres under lease in Nolan & Coke counties in the eastern Permian Basin, Texas
- Ongoing conventional oil and gas production:
  - √ 252 boepd (gross; Q4/20)¹
- Net Reserves and Resources total 11.6 million barrels of oil equivalent (mmboe)<sup>2,3</sup>
- No Debt

Pumpjack in Winchester's Mustang Oil Field, Nolan County, Texas



Notes:

Average daily production in Q4 2020 – refer to ASX release: Quarterly Activities Report to 31 December 2020.

6,000 cubic feet of gas is equivalent to 1 barrel of oil on a thermal energy basis.

WEL ASX Release 16 March 2021.

## **Company Snapshot**



### **Corporate**

#### **Key Metrics**

ASX Code	• WEL
Shares on issue	• 691 m
Unlisted options on issue	• 45 m
Share price	• A\$0.023 (12 March 2021)
Market Capitalisation <sup>1</sup>	• A\$15.9 m
Cash <sup>1</sup>	• A\$2.07 m
Debt	• NIL

#### **Operating Metrics**

Daily Production <sup>2</sup>	252 boepd gross; 187 boepd net to WI		
Lifting Costs	<ul> <li>US\$8.46 / barrel</li> </ul>		
Qtly Net Revenue (Q4 2020) <sup>2</sup>	• A\$507 K		
Leasehold - Gross	• 21,707 acres		
Leasehold – Net	• 18,856 acres		
Net Reserves & Resources <sup>3, 4</sup>	<ul> <li>Reserves (3P): 496 mboe</li> <li>Contingent Resources (2C): 4,352 mboe</li> <li>Prospective Resources (P50): 6,753 mboe</li> </ul>		

#### **Directors and Management**

Laurence Roe - Executive Chairman / CEO	40 years technical experience & exploration success – USA (inc Permian Basin, Texas), Australia, International
James Allchurch - Non Executive Director	Technical & investment experience – ASX
Larry Liu - Non Executive Director	Commercial & investment experience – China
Tony Peng - Non Executive Director	Finance & merchant banking experience, USA, CFO Helios Energy
Doug Holland – Chief Operations Officer (Houston)	Extensive US operational experience
Ed May – Financial Controller (Houston)	Financial and Leasing Manager

# Notes: 1. 2. 3.

At 31 December 2020; A\$/US\$ exchange rate at that time: \$0.70 – please refer to ASX release: Quarterly Activities Report to 31 December 2020

Average daily production in Q4 2020; net revenue in Q4 2020 – please refer to ASX release: Quarterly Activities Report to 31 December 2020. WI = Winchester's Working Interest.
6,000 cubic feet of gas is equivalent to 1 barrel of oil on a thermal energy basis; mboe = thousand barrels of oil equivalent; mmboe = million of barrels of oil equivalent.

WEL ASX Release 16 March 2021.

### **Company Snapshot**



### **Technical**

- Large lease position in the Permian Eastern Shelf (Nolan / Coke Counties)
- High Working Interests; Established Production
- Winchester operates controls its own destiny
- Leases covered by 3D seismic (exclusive to Winchester)
- Multiple stacked targets typically extending over a 3,000 ft interval
- Drilling is typically vertical, shallow (around 7,000 ft) and inexpensive (US\$700K D&C)<sup>1</sup>
- Extensive local infrastructure means a new well can be selling oil almost immediately after it is completed for production
- Strategy to create shareholder value by leveraging modern exploration science and technology to find, develop and exploit conventional oil and gas assets overlooked by previous explorers

#### WEL Reserves and Resources as of 31 December 2020<sup>2,3</sup>

Reserves - WEL Net Interests - Nolan County, 31 December 2020				
	Net Reserves		BO equiv.	
Category	Oil (mBO)	Gas (mmscf)	(mboe)	
Proved Developed Producing (PDP)	67.3	165.7	94.9	
Proved Developed Not Producing (PDNP)/Shut In	0.0	0.0	0.0	
Proved Undeveloped (PUD)	56.0	65.0	66.8	
Total Proved Reserves (1P)	123.3	230.7	161.8	
Probable Undeveloped	106.9	161.5	133.8	
Total Proved & Probable Reserves (2P)	230.2	392.2	295.6	
Possible Undeveloped	153.7	279.6	200.3	
Total Proved, Probable & Possible Reserves (3P)	383.9	671.8	495.8	

Contingent Resources - WEL Net Interests - Nolan County, 31 December 2020				
	Net Conting	ent Resources	BO equiv.	
Category	Oil (mBO)	Gas (mmscf)	(mboe)	
Contingent Resources (Low Estimate; 1C)	1,472	2,828	1,944	
Contingent Resources (Best Estimate; 2C)	2,923	8,572	4,352	
Contingent Resources (High Estimate; 3C)	5,625	24,969	9,787	

Prospective Resources - WEL Net Interests - Nolan County, 31 December 2020			
Net Prospective Resources BO equiv.			BO equiv.
Category	Oil (mBO)	Gas (mmscf)	(mboe)
Prospective Resources (Low Estimate; P90)	2,584	1,704	2,868
Prospective Resources (Best Estimate; P50)	5,994	4,554	6,753
Prospective Resources (High Estimate; P10)	13,512	11,969	15,507

#### Notes

- 1. Depths and costs are indicative only and will vary from well to well & subject to prevailing market conditions.
- 2. WEL ASX Release 16 March 2021.
- 3. Reserves are stated net to Winchester's working interest and after deductions for royalty payments.
  - All reserves estimates were prepared using probabilistic and deterministic methods. All resource estimates were prepared using probabilistic methods. All reserves aggregation was performed by arithmetic summation. All resource aggregations was performed probabilistically.
  - Cautionary note: the aggregate 1P estimate may be a very conservative estimate and the aggregate 3P estimate may be very optimistic due to the portfolio effects of arithmetic summation.
  - Production quantities are measured at the leases via a sales meter (gas) or in oil storage tanks.

### Permian Basin, Texas

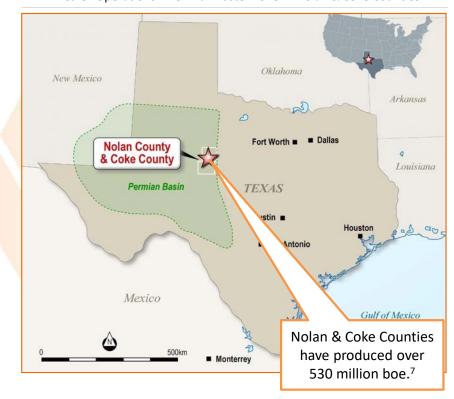


### Winchester active on Eastern Shelf

"The Permian Basin Is Now The World's Top Oil Producer"1

Permian Basin		
Stacked, proven, prolific oil producing horizons		
Technical Remaining Recoverable Resources <sup>2</sup>	20 billion bo & 16 TCF (Midland) 46 billion bo & 218 TCF (Delaware)	
Total oil and gas production to 20183	33 billion bo & 118 TCF	
Daily oil & gas production <sup>4</sup> :	4.2 million bopd & 15.4 BCFG	
Proportion of current US oil production (4.3 mmbo/10.7 mmbo) <sup>5</sup>	40%	
Proportion of US onshore rigs in Permian Basin: <sup>6</sup>	<b>52</b> %	
Number of ASX Juniors exclusively focused on the Permian:	1	

#### WEL Area Of Operations - Permian Eastern Shelf - Nolan & Coke Counties



Notes:

Forbes Magaxine – April 2019 USGS - 2016 (Midland Basin); USGS - 2018 (Delaware Basin).

en.wikipedia.org/wiki/Permian\_Basin\_(North\_America)
US EIA Drilling Productivity Report, 13 July 2020.
U.S. Crude Oil Production - Historical Chart | MacroTrends

Baker Hughes Rig Count 14 Aug 2020.

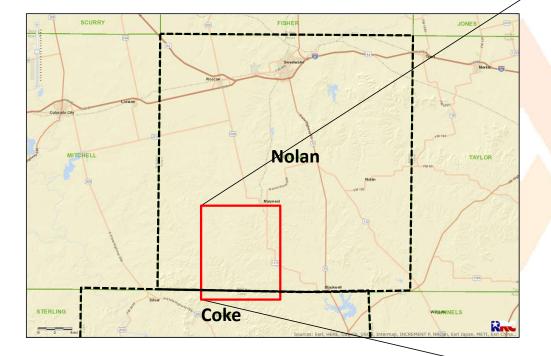
DrillingInfo Nov 2020.

## Nolan County Project - Land and Lease Status

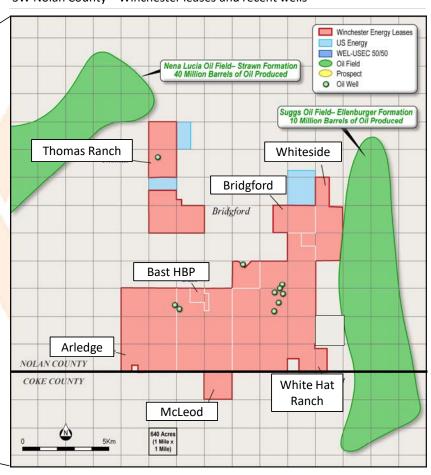


### **Eastern Shelf - Nolan and Coke Counties**

Winchester's Nolan County Project covers a large contiguous position, with over 19,500 net acres under lease, primarily in Nolan County.



#### SW Nolan County – Winchester leases and recent wells



### Nolan County Project – Depositional Environments

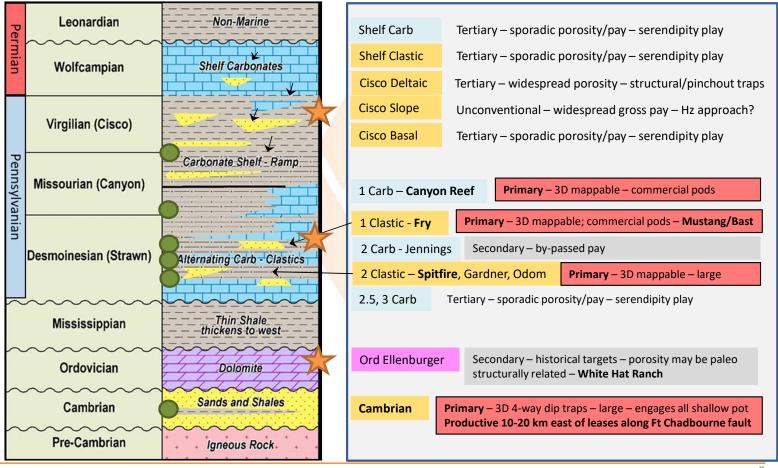


### **Key Zones and Potential**

- Local production from multiple clastic and carbonate reservoirs in the Cambrian, Ellenburger, Strawn, Cisco and shallower zones.
- Current focus is on development of Mustang Field (Strawn Fry Sand) and Lightning Prospect (Cisco Sands).
- Significant conventional oil potential in untested Cambrian prospects and leads.
- Notional depths range from 4,500 ft (Top Cisco) to 7,500 ft (Top Cambrian).



Eastern Shelf Stratigraphy (in part)



## Nolan County Project – Historical Production and WEL 3D Seismic



### Winchester properties and 3D seismic overlying local production

- Over 18,856 contiguous net acres under lease, primarily in Nolan County.
- Leases covered by 65 mi<sup>2</sup> of 3D seismic exclusive to Winchester.
- Local Production from multiple clastic and carbonate reservoirs in the Cambrian, Ellenburger, Strawn, Cisco and shallower zones.
- Allocated Production by Fields:

✓ Penn/Strawn Carb: 50 MMBO✓ Ellenburger: 28 MMBO

✓ Cisco/Canyon 29 MMBO

Strawn 20 MMBO

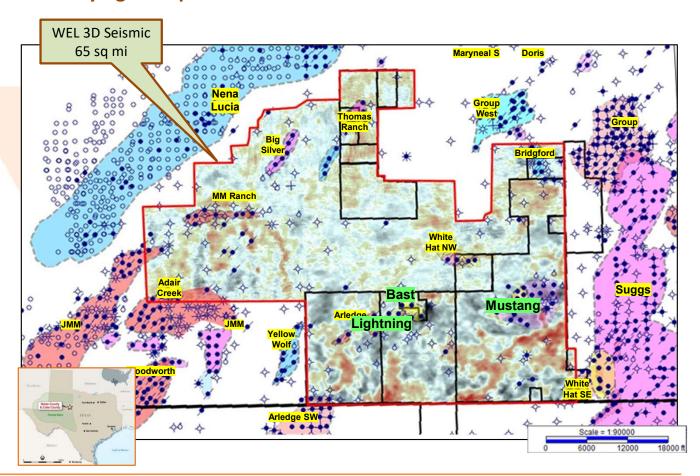
### **Key Producing Intervals**

Cisco

**Strawn Carbonates** 

**Strawn Clastics** 

Ellenburger

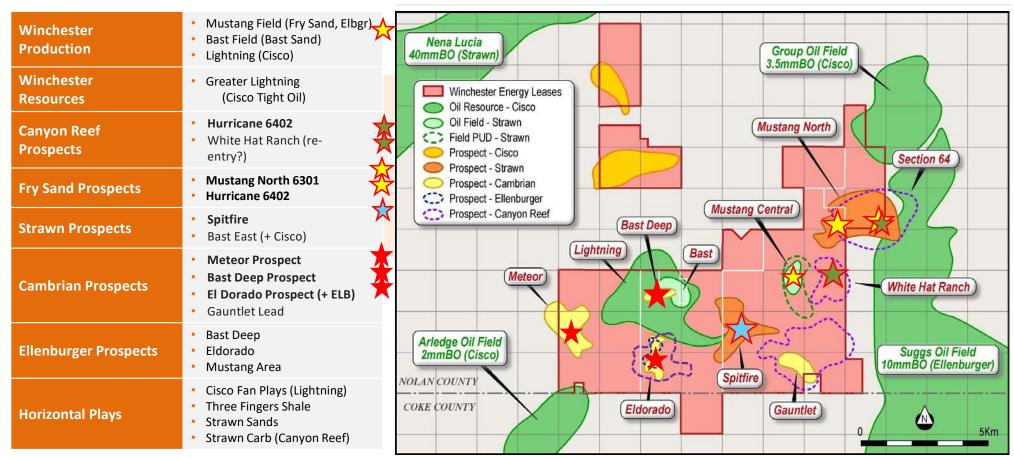


## Nolan County Project - Prospect and Play Summary



### 2021 Review - Multiple Prospects and Play Types

Winchester Energy leases and oil fields, prospects and leads



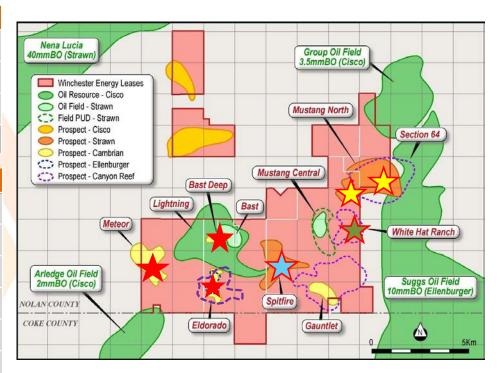
## Nolan County Project - Prospect and Play Summary



### Gross Resources (Unrisked)<sup>1</sup>

Gross Contingent Resources	P90 mboe	P50 mboe	P10 mboe
Lightning Cisco	2,174.2	4,822.5	11,015.3
Bast Field (Primary)	143.0	438.5	935.2
Bast Field (Secondary)	242.2	471.7	932.0
Total	2,559	5,733	12,883

Gross Prospective Resources	P90 mboe	P50 mboe	P10 mboe
Bast Deep	381.8	948.2	2,340.5
Spitfire	1,222.7	2,730.7	6,030.2
Meteor	694.8	1,934.5	4,685.8
Hurricane (Canyon Reef) <sup>1</sup>	560.3	1,036.7	1,910.3
Mustang North <sup>2</sup>	287.6	623.1	1,344.0
El Dorado	519.2	1,358.5	3,516.8
Total	3,666	8,632	19,828
<b>Grand Total</b>	6,225	14,635	32,711



WEL leases cover only 50% of Mire's assessed volumes – the volumes shown have been scaled accordingly. WEL leases cover only 80% of Mire's assessed volumes – the volumes shown have been scaled accordingly.

## Nolan County Project



### **Proposed Forward Program**

### Q2/Q3 2021

- Ongoing production from Mustang and Bast oil fields.
- Low-risk drill/workover program including 0.95 – 2.34 million boe potential Bast Deep prospect

#### Q3/Q4 2021

- Ongoing production
- Low/Med-risk drill/workover program with
   2.7 6 mmboe Spitfire potential
   upside; Meteor subject to Bast Deep results
- Consolidate increasing reserves, production
   & cash-flow
- Farmout higher risk operations

#### 2022

- Ongoing production and vertical drilling
- Introduce horizontal drill program (Lightning Cisco and/or Hurricane Canyon Reef)
- Seek local farminee to defray cost and risk.

April – Bast #1 Workover

May – Bast Deep Well

June - McLeod 17-03 w/over

July – Mustang 21-06 Well

Meteor

Bast A #1 Workover

Spitfire

El Dorado

Hurricane

Mustang North

Mustang / Mustang North

Hurricane

Bast Flood?

Hurricane / Mustang North Hz

Lightning Cisco Hz

## Nolan County Project



### **Upcoming Activity**

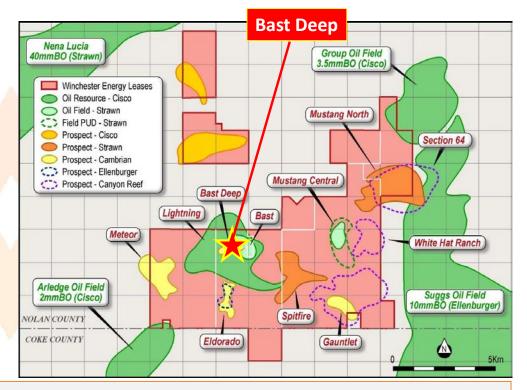
- > 2021 Q2/Q3 Program
  - ✓ Bast Deep
  - ✓ Mustang Development
  - ✓ Workovers

## Bast Deep - High Impact Potential



### Successful Cambrian Test will be "Game-Changer" for Winchester

Bast Deep Prospect		
Gross Prospective Resources <sup>1</sup>	0.95 million boe (P50/Best Estimate) 2.34 million boe (P10/High Estimate)	
Primary Target	Cambrian Sandstone (4 way dip)	
Secondary Target	Ellenburger Fm	
Additional Targets	Bast Sands (Strawn)	
Programmed Total Depth	7,700 ft	
Estimated Costs (100%)	DHC: US\$400,000 Completion: US\$400,000	
Estimated Spud Date	May 2021	



Objective: To test multiple closed targets along the west Bast Structure – low risk Strawn bailout

Cambrian success will confirm play type and lead to accelerated program at Meteor (Mean est. Prospective Resource of 2.4 mmboe) and El Dorado (Mean est. Prospective Resource of 1.8 mmboe)

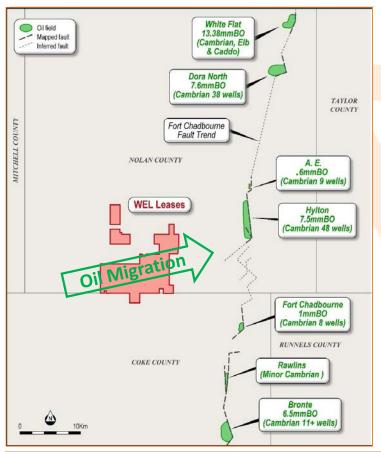
Notes:

## Nolan County Cambrian – High Impact Exploration Play



### **Cambrian Prospectivity - Regional**

Cambrian Fields - Fort Chadbourne Fault Trend



#### Cambrian Production Summary – Fort Chadbourne Fault trend

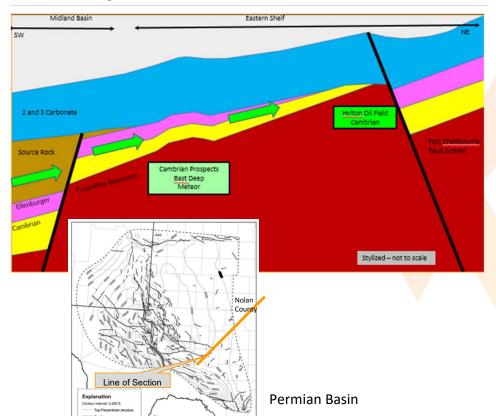
Field	Cum Production	Producing Zones
White Flat	13.4 mmBO	Cambrian, Ellenburger, Caddo
Dora North	7.7 mmBO	Cambrian
A.E.	0.6 mmBO	Cambrian
Hylton	7.5 mmBO	Cambrian
Fort Chadbourne	1.0 mmBO	Cambrian
Rawlins	Minor	Cambrian
Bronte	6.5 mmBO	Cambrian
Total ex White Flat	23.3 mmBO	Cambrian Only
Total All	36.7 mmBO	Cambrian, Ellenburger, Caddo

## Nolan County Cambrian – High Impact Exploration Play

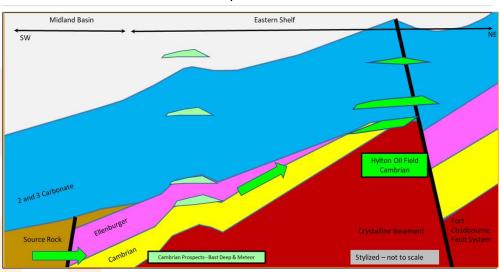


### **Cambrian Prospectivity - Regional Charge Model**

Cambrian Charge Model



### Cambrian Fields and Potential Traps



**Pre-Cambrian Structure** 

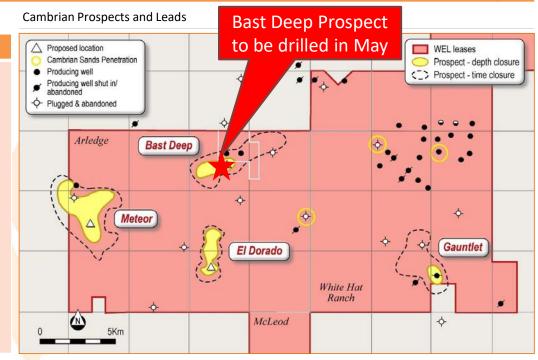
## Nolan County Cambrian – High Impact Exploration Play



### **Cambrian Prospectivity - Regional**

#### **Cambrian Play**

- Primary Target Structural closures at Cambrian Sandstone level.
- This thick, porous widespread reservoir has produced from nearby fields. Structures 10 miles to the east have produced 15+ MMBO from the Cambrian Sandstone.
- All prospects are structural closures mapped on high quality 3D seismic.
- Three **off-structure** penetrations of the Cambrian on the 3D have good reservoir properties but were wet.
- The Cambrian sandstone is top sealed by the thick, largely tight Ellenburger Dolomite.
- Cambrian closures have associated Ellenburger, Odom and Strawn closures and targets.



#### Winchester Cambrian Prospects

Prospect	Gross Prospective Resource (Best Estimate; P50)	Gross Prospective Resource (High Estimate; P10)
Bast Deep	0.95 million boe	2.34 million boe
Meteor	1.94 million boe	4.69 million boe
El Dorado	1.36 million boe	3.52 million boe

## Bast Deep – Strawn Sands offer additional low risk target

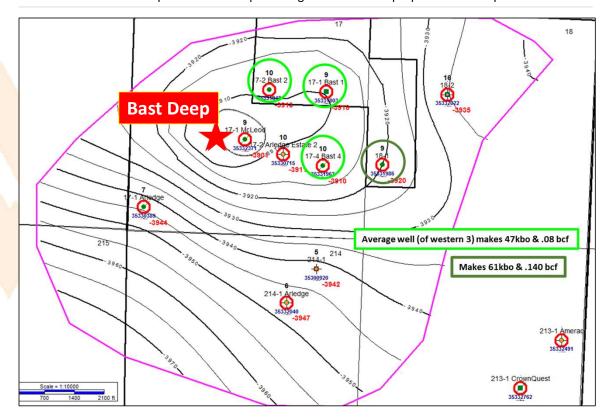


### Bast Deep well to also penetrate western side of existing oil field

Bast Field - Strawn Sst Depth Structure Map showing Production and proposed Bast Deep location.

#### **Bast Deep**

- Secondary Target is the Upper Strawn sandstone. This 10' sand has produced oil in four adjacent wells with an average ultimate recovery of 47,000 barrels per well.
- This sand is likely present at Bast Deep and up-dip to existing production.
- Additional targets Ellenburger and Cisco oil pay is present in nearby wells.



## Nolan County Project



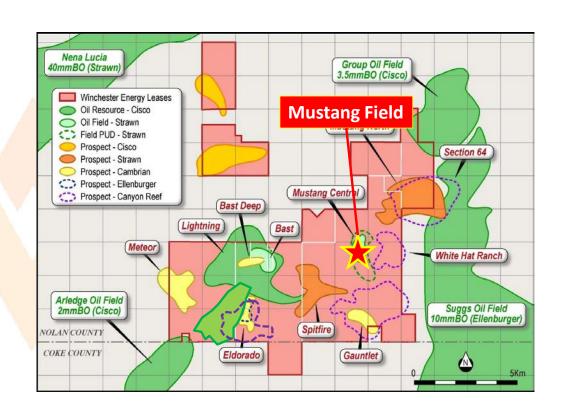
### **Upcoming Activity**

- > 2021 Q2/Q3 Program
  - ✓ Bast Deep
  - ✓ Mustang Development
  - ✓ Workovers



### Mustang development well – WHR 21-06

WHR 21-06		
Reserves (PUD)	74 mboe	
Primary Target	Strawn (Fry Sand; 5,000- 6,000 ft)	
Secondary Target	Ellenburger Fm (7,000 ft)	
Additional Targets	None	
Programmed Total Depth	7,200 ft	
Estimated Costs (100%)	DHC: US\$350,000 Completion: US\$350,000	
Estimated Spud Date	July 2021	



**Objective: Fry Sand step-out development location** 

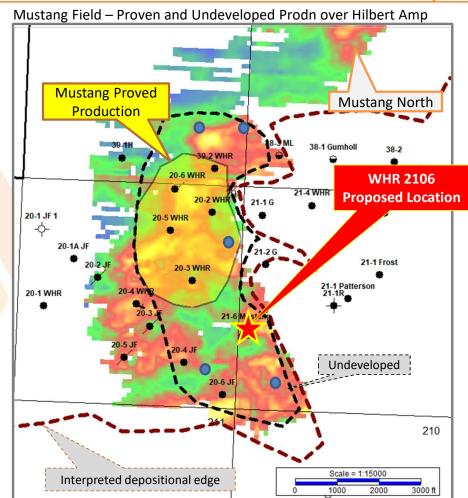
### Nolan County Project – Development Program



### **Fry Sand Step-out**

#### **Field Mapping**

- The Mustang Oil Field is a stratigraphic trap formed by the up-dip pinchout of the westerly dipping Fry Sst. The Fry was deposited from the adjoining shelf to the east via a series of incised channels, with the sands ponding at the base of the slope, typically in a NE-SW orientation.
- Deposition occurred in a number of separate pulses resulting in a number of discrete pods.
- ➤ The proven Mustang Central pod covers approx. 350 acres with up to six more drilling locations identified.



Potential Mustang Development Locations

21

### Nolan County Project – Development Program

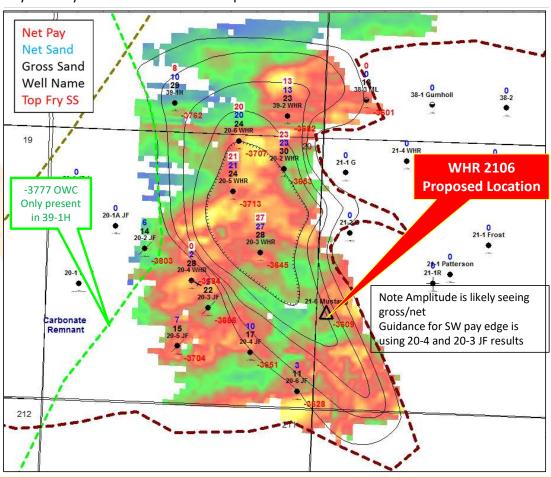


### **Fry Sand Step-out**

#### **Field Mapping**

- The Mustang Oil Field is a stratigraphic trap formed by the up-dip pinch-out of the westerly dipping Fry Sst. The Fry was deposited from the adjoining shelf to the east via a series of incised channels, with the sands ponding at the base of the slope, typically in a NE-SW orientation.
- Deposition occurred in a number of separate pulses resulting in a number of discrete pods.
- ➤ The proven Mustang Central pod covers approx. 350 acres with up to six more drilling locations identified.

#### Fry Net Pay from Wells – Hilbert Amp Guidance



## Nolan County Project



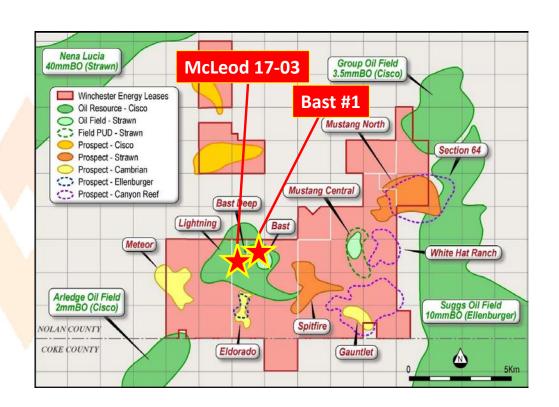
### **Upcoming Activity**

- > 2021 Q2/Q3 Program
  - ✓ Bast Deep
  - ✓ Mustang Development
  - ✓ Workovers



### **Workovers - fracture stimulate Cisco Sands**

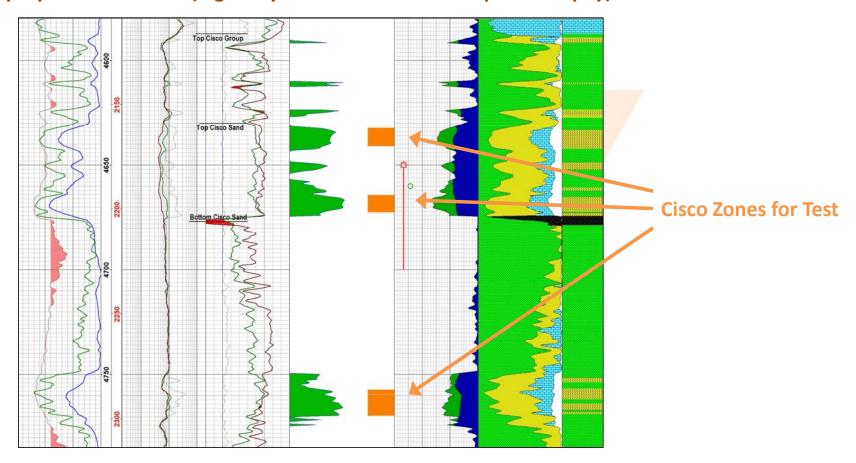
Bast #1 / McLeod 17-03 Workovers		
Estimated Recovery per well	15 mbo each	
Primary Stimulation target	Cisco Sands	
Secondary Target	None	
Additional Targets	None	
Estimated Workover Costs (100%)	US\$120K per well	
Estimated Workover Date	April / June 2021	



Objective: Low-risk workover to stimulate and improve existing Cisco production

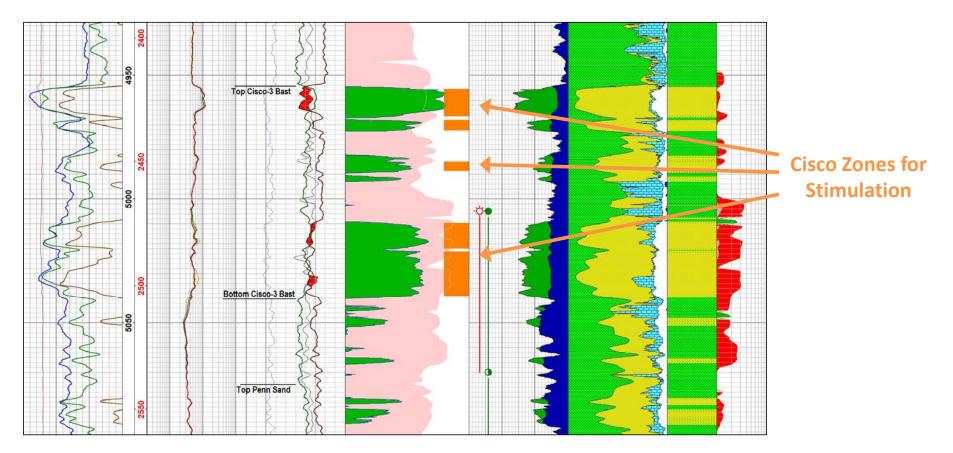


## Bast #1 proposed workover (log analysis identifies untested potential pay)





## McLeod 17-03 proposed workover (log analysis identifies good, unstimulated pay)





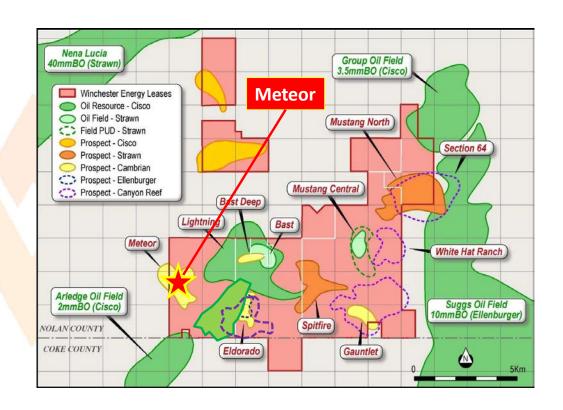
### **Nolan County Project**

- ➤ 2021 Q3/Q4 Candidate Prospect Details
  - ✓ Meteor
  - ✓ Spitfire
  - ✓ El Dorado
  - ✓ Mustang North 63-01
  - ✓ Hurricane 64-02
  - ✓ Lightning Upper Cisco Horizontal



### **Cambrian Prospect**

Meteor		
Gross Prospective Resources <sup>1</sup>	1.94 mmboe (P 4.69 mmboe (P	•
Primary Target	Cambrian Sands	stone (7,800 ft)
Secondary Target	Ellenburger Fm	(7,000 ft)
Additional Targets	Odom	
Programmed Total Depth	7,800 ft	
Estimated Costs (100%)	DHC: Completion:	US\$500,000 US\$350,000
Estimated Spud Date	2H 2021	



Objective: To test potential 1.9 mmBO prospect (P50) in Cambrian four way dip structure

Notes:

<sup>1.</sup> Refer WEL ASX Release 16 March 2021.

## **Meteor Prospect**

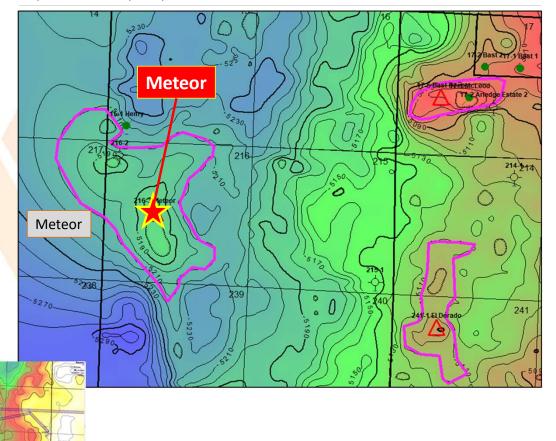


### **High Impact Cambrian Test – 7,800 ft**

#### Meteor

- Primary Target Cambrian Sandstone at 7,800 ft.
- 4 way dip structural closure mapped on high quality 3D seismic.
- None of the local wells penetrate the Cambrian but out-of-structure Cambrian sands 5 miles to the east are thick with good porosity.
- A 40 foot closure is mapped over 300 acres.
- Secondary Targets The overlying Ellenburger dolomite is also structurally closed and produced a minor amount of oil in the north edge of the prospect at the Henry well. Other shallow reservoirs are prospective.

#### Depth Structure Map – Top Cambrian Fm



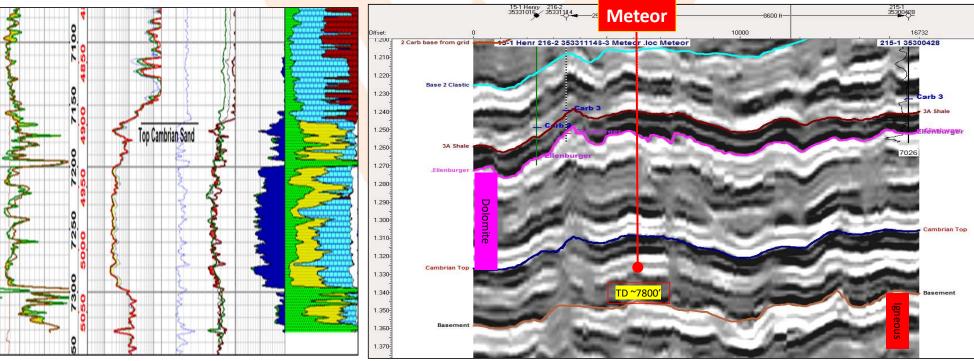
## **Meteor Prospect**

# WINCHESTER

### **High Impact Cambrian Test – 7,800 ft**

21-2G Nearby Cambrian Penetration





Seismic Cross Section shown proposed Meteor location (Hilbert)



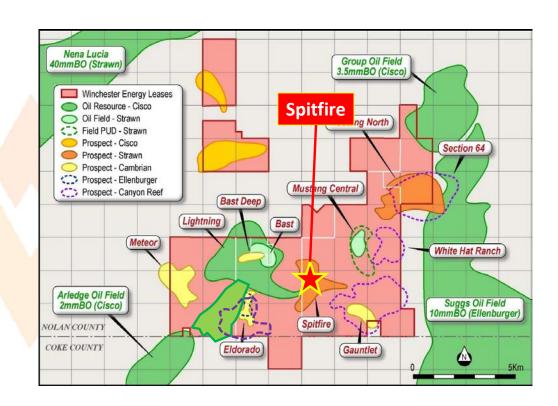
### **Nolan County Project**

- ➤ 2021 Q3/Q4 Candidate Prospect Details
  - ✓ Meteor
  - ✓ Spitfire
  - ✓ El Dorado
  - ✓ Mustang North 63-01
  - ✓ Hurricane 64-02
  - ✓ Lightning Upper Cisco Horizontal



### Strawn Channel Test - 7,200 ft

Spitfire		
Gross Prospective Resources <sup>1</sup>	2.7 mmboe (P50) 6.0 mmboe (P10)	
Primary Target	Strawn Sandstone Channel (6,000 – 6,500 ft)	
Secondary Target	Ellenburger Fm (7,000 ft)	
Additional Targets	Nil	
Programmed Total Depth	7,200 ft	
Estimated Costs (100%)	DHC: US\$500,000 Completion: US\$350,000	
Estimated Spud Date	2H 2021	



### Objective: To test channel sand anomaly, well defined by 3D seismic, in the Strawn stratigraphic section

Notes:

<sup>1.</sup> Refer WEL ASX Release 16 March 2021.

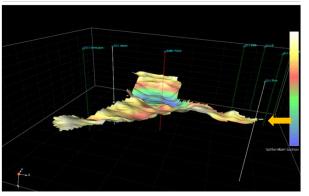


### Strawn Channel Test - 7,200 ft

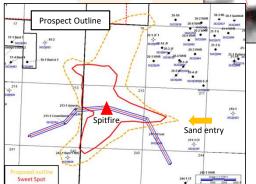
### **Spitfire**

- The Spitfire Prospect will test a channel feature mapped on 3D seismic. The interval was penetrated at the channel edge in the McLeod 213 Amerac #1, where it penetrated 30 feet of gross sand with 7 feet of calculated pay. The interpreted target is anticipated to be up to 80 feet thick with an average net pay of 41 ft per Kurt Mire and Assoc.
- The prospect is also anticipated to have Penn Carb and Penn Shale secondary targets.
- Fractured Ellenburger remains an exploration target.

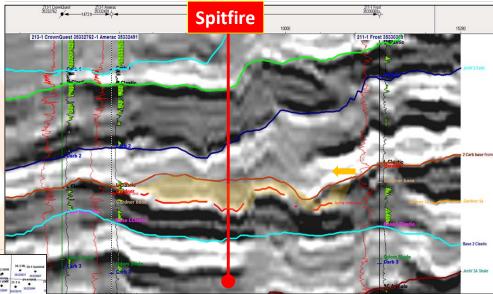
#### Isochron in 3D



#### **Prospect Outline**



#### Spitfire – Seismic Interpretation



AEMIC 17 March 2021

33

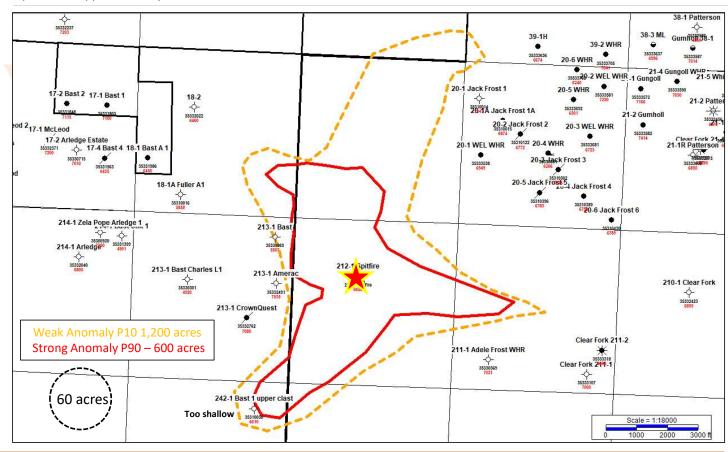


### Strawn Channel Test – 7,200 ft; Seismic Anomaly Extent

#### Spitfire - Mapped Anomaly

#### **Spitfire - 3D Seismic Definition**

- Prospect is defined on high quality 3D seismic and covers up to 1,200 acres.
- Prospective areas (used in resource assessment):
  - > P90 = 320 ac;
  - > P10 = 1,050 ac
- Calibration with wells ties the anomaly to the very top of the 2 Clastic stratigraphically below Mustang to the east.



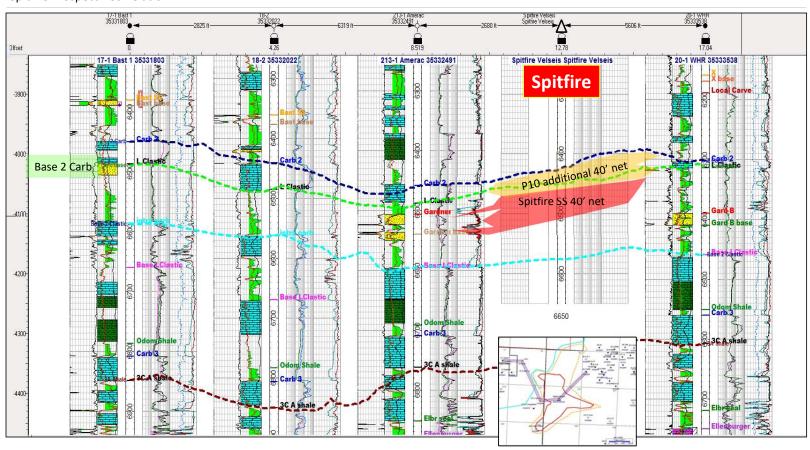


### **Drill Location Correlation**

### Spitfire

- The seismic anomaly is at the same level as the thin tight Gardner stringers at 213-1 Amerac, which may be oil bearing.
- The well to the east at Mustang are tight shale and limestone at this level.
- The thickness of the potential sand is at least 50' (40' net) - and double this size is possible in a P10 case.
- Sands of this thickness at this level are rare but are seen to the northeast in Section 71.

#### **Spitfire Prospect - Correlation**





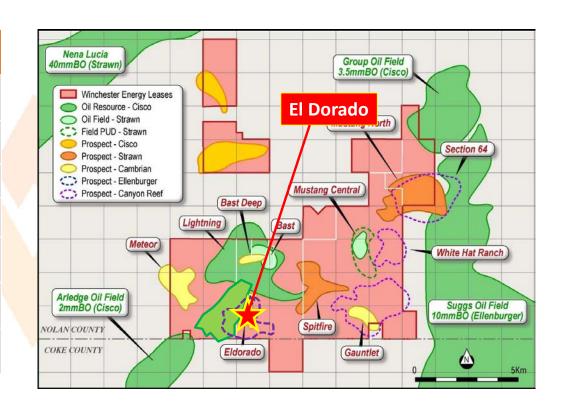
### **Nolan County Project**

- ➤ 2021 Q3/Q4 Candidate Prospect Details
  - ✓ Meteor
  - ✓ Spitfire
  - ✓ El Dorado
  - ✓ Mustang North S63
  - ✓ Mustang North (Hurricane) 64-02
  - ✓ Lightning Upper Cisco Horizontal



### Cambrian / Ordovician Test – 8,000 ft

El Dorado							
Gross Prospective Resources <sup>1</sup>	1.36 mmboe (P50/Best Estimate) 3.52 mmboe (P10/High Estimate)						
Primary Targets	Cambrian Sandstone Ellenburger Fm (7,000 ft)						
Secondary Target	Cisco Sands (4,000 – 4,800 ft)						
Additional Targets	Odom						
Programmed Total Depth	8,000 ft						
Estimated Costs (100%)	DHC: US\$500,000 Completion: US\$350,000						
Estimated Spud Date	2H 2021						



### Objective: To test multiple closed targets on untested El Dorado Structure

Notes

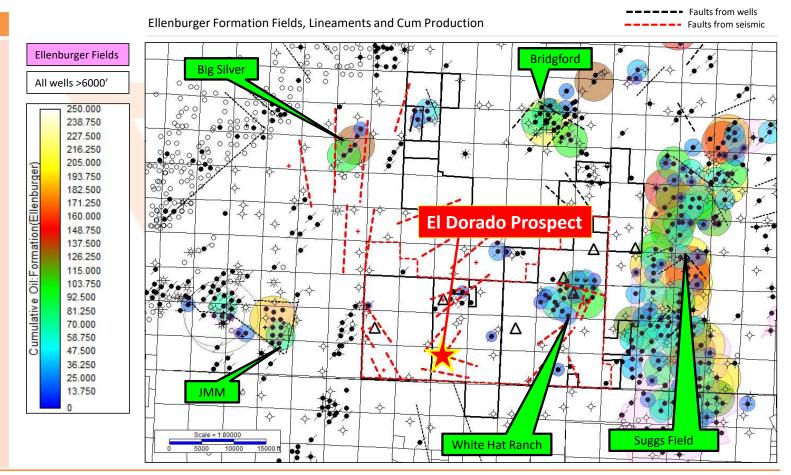
1. Refer WEL ASX Release 16 March 2021.



### Cambrian / Ordovician Test – 8,000 ft

#### **El Dorado Prospect**

- Closed structure of over 1000 ac.
- Ellenburger shows structural closure and processing has suggested changes in velocity of the carbonates that may correspond to potential areas of fracture and potentially karstification.
- El Dorado is located at the convergence of a number of faults / lineaments. Winchester's analysis suggests that such a position is typically associated with improved Ellenburger porosity.
- Four way closure also mapped at the Cambrian sand level
- Mapped closure at the Upper Cisco Sand productive in the recently discovered Lightning field
- A potential reef development can be seen at the Odom level on the Structural high



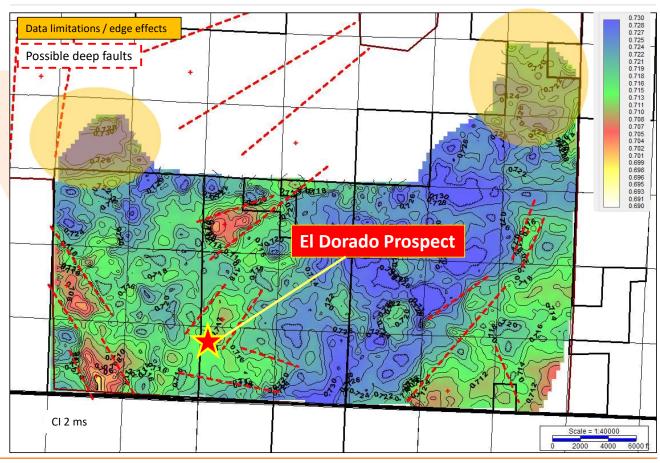


### Cambrian / Ordovician Test – 8,000 ft

#### **El Dorado Prospect - Ellenburger**

- The superior data quality of the South Antelope cube allows an isochron to the Ellenburger but the isochron to the Cambrian is similar
- The mapped paleo highs are more robust and small features are imaged.
- Mapping clearly defines paleo structures and lineaments – the NE corner of the cube is still problematic and is discounted
- Four way closure mapped at the Cambrian sand level

Isochron Map: Interval from Big Red Shale to Ellenburger Formation



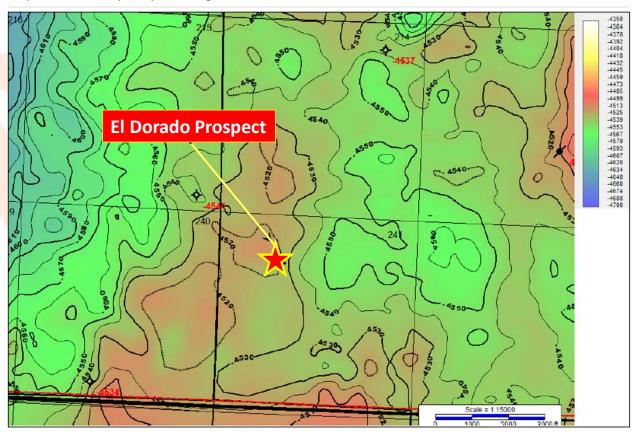


### Cambrian / Ordovician Test – 8,000 ft

#### **El Dorado Prospect**

- El Dorado closed structure of over 1000 acres
- Ellenburger shows structural closure and processing has suggested changes in velocity of the carbonates that may correspond to potential areas of fracture and potentially karstification.
- Four way closure also mapped at the Cambrian sand level
- Mapped closure at the Upper Cisco Sand productive in the recently discovered Lightning field
- A potential reef development can be seen at the Odom level on the Structural high

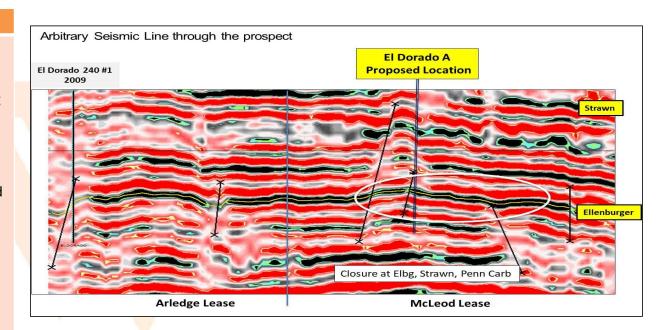
#### Depth Structure Map - Top Ellenburger Formation





#### **El Dorado Prospect**

- El Dorado closed structure of over 1000 acres
- Ellenburger shows structural closure and processing has suggested changes in velocity of the carbonates that may correspond to potential areas of fracture and potentially karstification.
- Four way closure also mapped at the Cambrian sand level
- Mapped closure at the Upper Cisco Sand productive in the recently discovered Lightning field
- A potential reef development can be seen at the Odom level on the Structural high





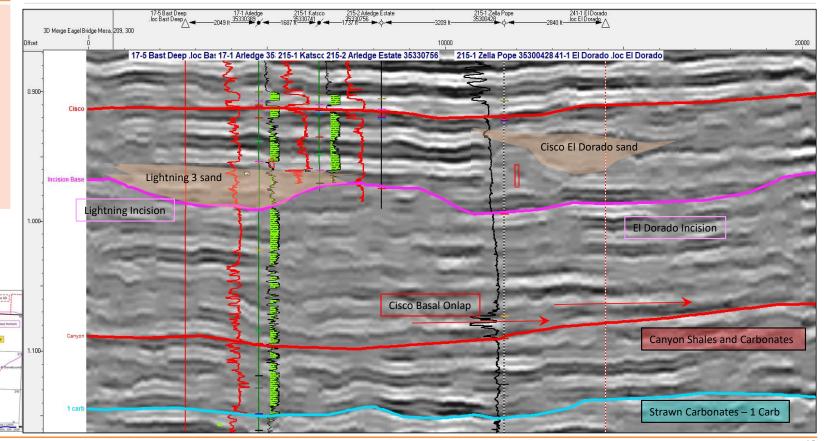
### **Cisco Sands - El Dorado Incision – Traverse from Lightning**

#### **El Dorado Prospect**

 Cisco Sand potential at El Dorado based on well location that should intersect interpreted Cisco Sand Channel – separate from Lightning Cisco.

· Possible tight oil play.

 ${\sf El\ Dorado\ Seismic\ Section-Cisco\ incision}$ 



# Nolan County Project – 2021 Q3/Q4 Program



## **Nolan County Project**

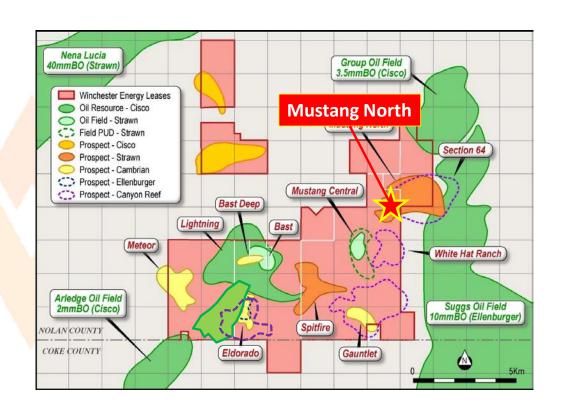
- ➤ 2021 Q3/Q4 Candidate Prospect Details
  - ✓ Meteor
  - ✓ Spitfire
  - ✓ El Dorado
  - ✓ Mustang North S63
  - ✓ Hurricane 64-02
  - ✓ Lightning Upper Cisco Horizontal

# Mustang North Prospect - WHR 6301



#### WHR 6301 - Low-risk field extension

Mustang North - WHR 6301							
Gross Prospective Resources <sup>1</sup>	623 mboe (P50/Best Estimate) 1,344 mboe (P10/High Estimate)						
Primary Targets	Strawn (Fry Sand; 5,000- 6,000 ft)						
Secondary Target	Canyon Reef; Ellenburger Fm						
Additional Targets	Nil						
Programmed Total Depth	7,200 ft						
Estimated Costs (100%)	DHC: US\$350,000 Completion: US\$350,000						
Estimated Spud Date	2H 2021						



Objective: To test Strawn Sands including the productive Fry sand, updip and one section from the Mustang Field

Notes:

<sup>1.</sup> Refer WEL ASX Release 16 March 2021.

# Mustang North Prospect - WHR 6301

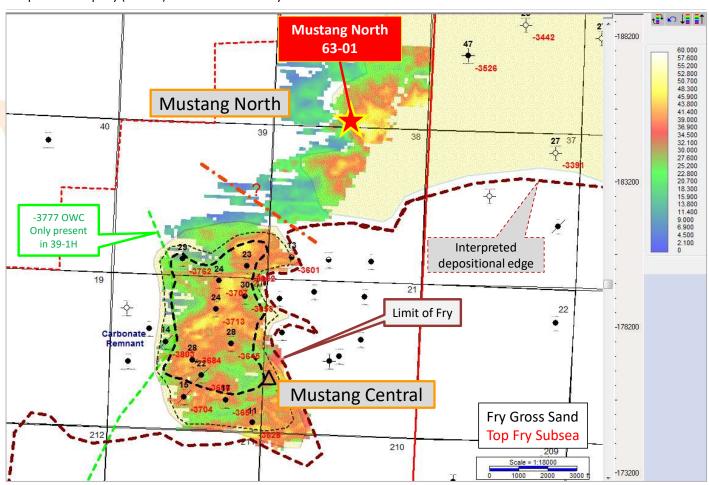


#### **WHR 6301**

#### WHR 6301 - Mustang North

- Remapping of 3D seismic indicates productive trend at Mustang Central potentially extending to the northeast into Sections 38 and 63.
- Initial Mustang North drilling location in Section 63 defined on 3D seismic

Amplitude - Top Fry (Hilbert) - Gross Sand Overlay



## Mustang North Prospect - WHR 6301

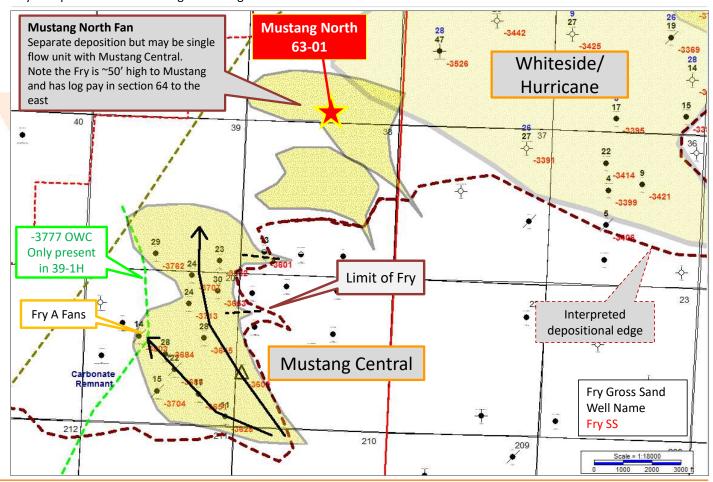


#### Low-risk field extension

#### WHR 6301 - Mustang North

- Remapping of 3D seismic indicates productive trend at Mustang Central potentially extending to the northeast into Sections 38 and 63.
- Initial Mustang North drilling location in Section 63 defined on 3D seismic

Fry Interpreted Fans – Mustang – Mustang North and Extension



# Nolan County Project – 2021 Q3/Q4 Program



### **Nolan County Project**

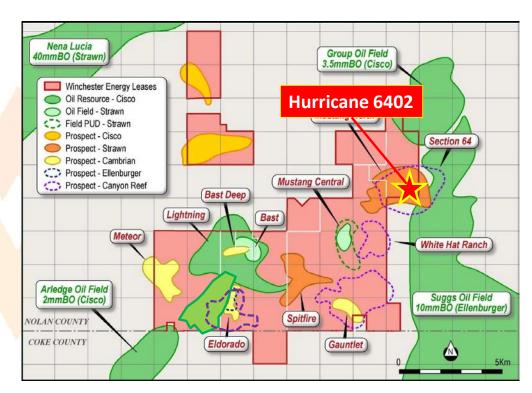
- ➤ 2021 Q3/Q4 Candidate Prospect Details
  - ✓ Meteor
  - ✓ Spitfire
  - ✓ El Dorado
  - ✓ Mustang North 63-01
  - ✓ Hurricane 64-02
  - ✓ Lightning Upper Cisco Horizontal

47



### Canyon Reef and Fry potential with substantial follow-up

Hurricane 64-02							
Gross Prospective Resources <sup>1</sup>	1.04 mmboe (P50/Best Estimate) 1.91 mmboe (P10/High Estimate)						
Primary Target	Canyon Reef						
Secondary Target	Fry Sand						
Additional Targets	Ellenburger Fm (7,000 ft)						
Programmed Total Depth	6,900 ft						
Estimated Costs (100%)	DHC: US\$500,000 Completion: US\$350,000						
Estimated Spud Date	2H 2021						



Objective: Test Canyon Reef and Fry sandstones stratigraphically trapped up-dip from Mustang plus deeper objectives

Notes: 1. Refer WEL ASX Release 16 March 2021.

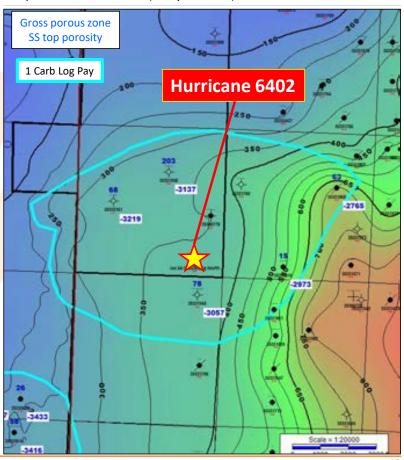


### **Canyon Reef Potential**

#### **Mustang North – Hurricane 64-02**

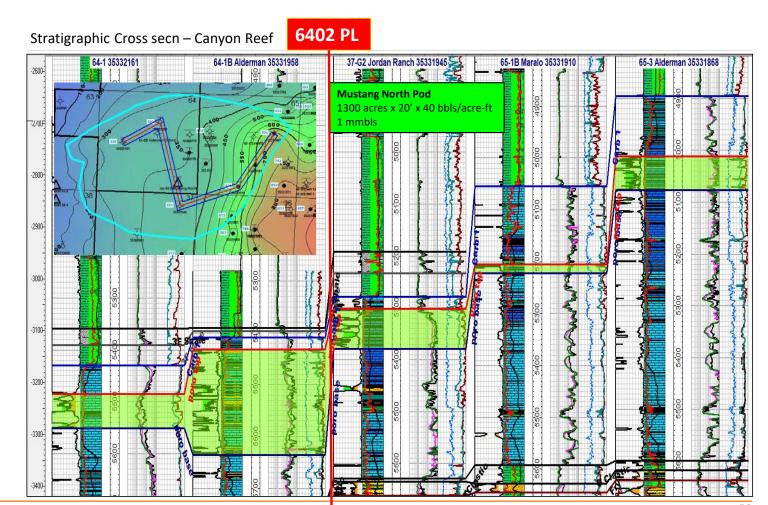
- Prospective area covers 1,300 acres (from well control). There are five wells in the area with log pay; net pay ranges up to 200 ft and is expected to average at least 20'.
- The proposed Hurricane 6402 well is located within the prospect area with net pay expected to exceed 80 feet.
- The two wells off WEL current acreage in S65 are thinner and less certain on logs.

#### Isopach - 1 Carbonate (Canyon Reef)





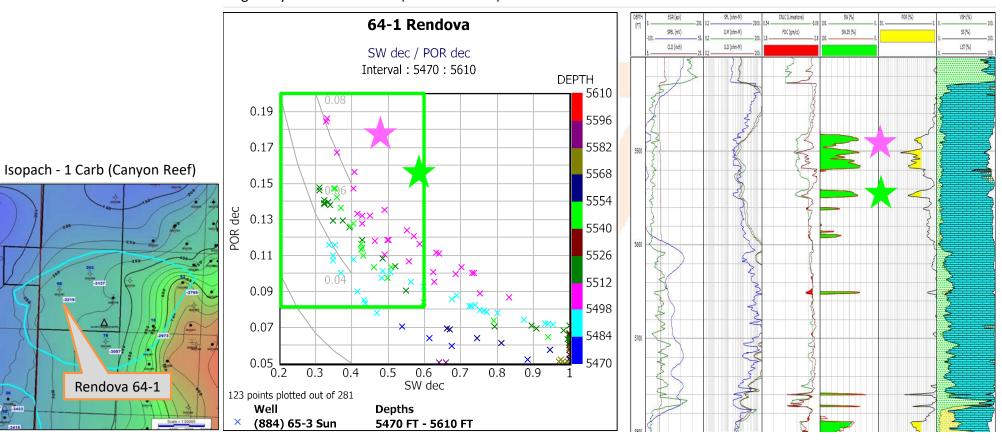
### **Canyon Reef Potential**





### Canyon Reef analog well: 1991 Rendova Oil: Tubb-Christopher, Melvin C #1 - 68 feet interpreted pay

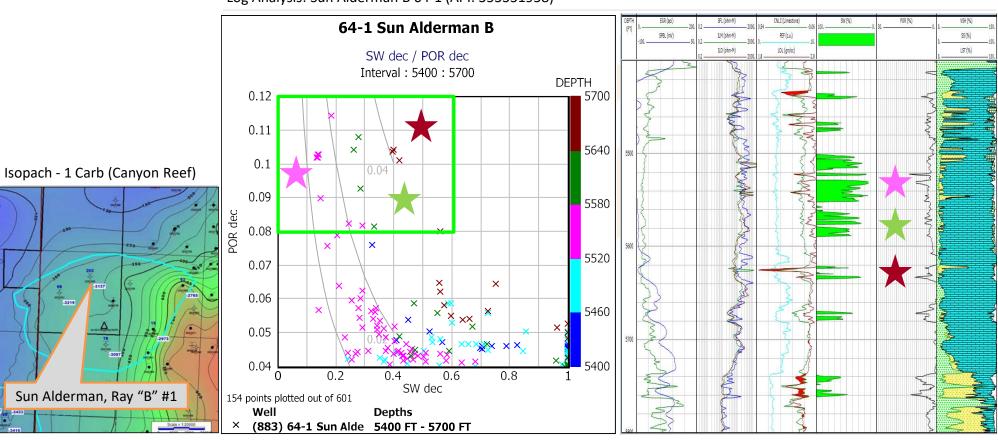
Log Analysis: 64-1 Rendova (API: 35332161)





## Canyon Reef analog well: 1986 Sun Expln: Alderman, Ray "B" #1

Log Analysis: Sun Alderman B 64-1 (API: 353331958)



# Nolan County Project – 2021 Q3/Q4 Program



### **Nolan County Project**

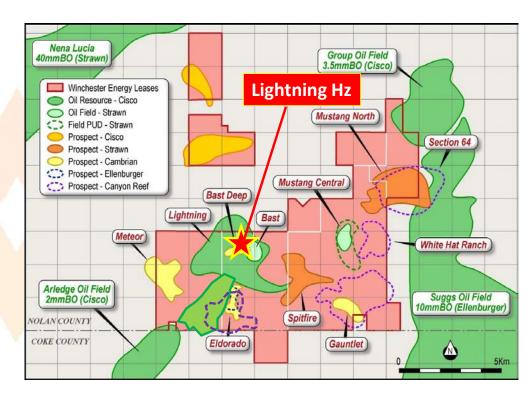
- ➤ 2021 Q3/Q4 Candidate Prospect Details
  - ✓ Meteor
  - ✓ Spitfire
  - ✓ El Dorado
  - ✓ Mustang North S63
  - ✓ Mustang North (Hurricane) 64-02
  - ✓ Lightning Upper Cisco Horizontal

### Cisco "B" Sand Horizontal



### **Lightning Area – Upper Cisco "B" Sand – 7,500 ft horizontal well**

Lightning Horizontal							
Gross Contingent Resources <sup>1</sup>	4.82 mmboe (P50/Best Estimate) 11.01 mmboe (P10/High Estimate)						
Primary Target	Upper Cisco "B" Sand						
Secondary Target	-						
Additional Targets	-						
Programmed Total Depth	12,500 ft (7,500 ft Hz)						
Estimated Costs (100%)	DHC: US\$1,500,000 Completion: US\$2,500,000						
Estimated Spud Date	2022						



### Objective: Extensive penetration and stimulation of oil-bearing Cisco Sands

Notes: 1. Refer WEL ASX Release 16 March 2021.

## Cisco "B" Sand Horizontal

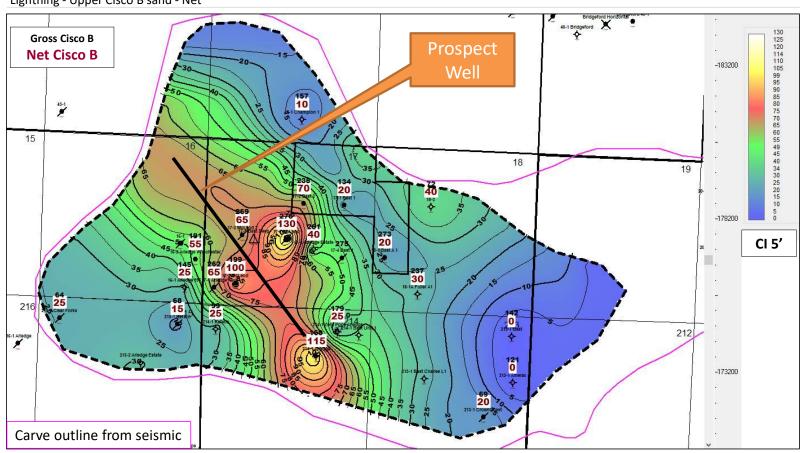


### **Lightning Upper Cisco B Sand – Net Sand**

#### Upper Cisco – "B" Sand

- Gross OIP estimated at 42 mmbo
- Gross Contingent Resource (P50)
   Estimate: 4.8 million boe
- Sand distribution as mapped can accommodate multiple 7,500 ft horizontal wells.
- Well costs (D+C) estimated at US\$4MM

Lightning - Upper Cisco B sand - Net



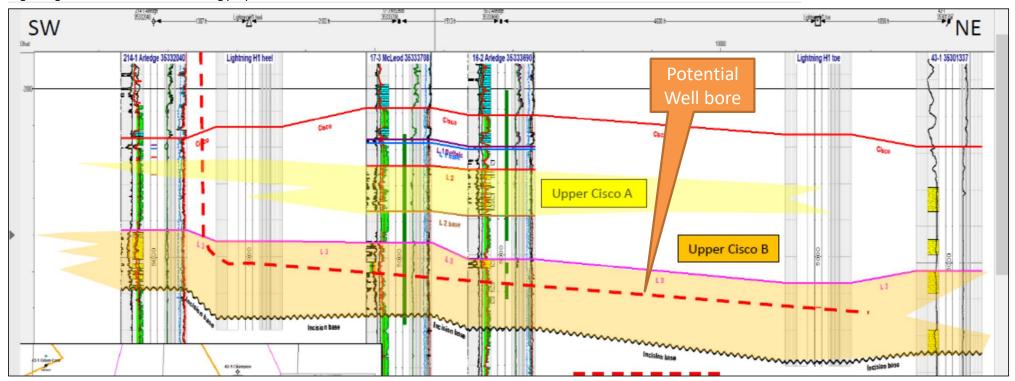
AEMC March 2021 55

## Cisco "B" Sand Horizontal



### **Lightning Upper Cisco – Potential well-bore path**

Lightning – Cisco Cross Section showing proposed well bore



50

# Nolan County Project – 2021



#### 2021

#### Phase 1 to July

- Apr Bast #1 Workover
- May Bast Deep Well
- Jun McLeod 17-03 Workover
- July Mustang 26-01 Well

#### Phase 2

Post July and subject to Phase 1 results

- Meteor
- Bast A#1 Recompletion
- Spitfire
- Eldorado
- Hurricane
- **Mustang North**

	Winchester Energy Ltd			2021										
	Drilling Schedule Permian Basin	WEL WI	Jan	Feb	Mar	Apr	May	Jun	Jul	Aug	Sep	Oct	Nov	Dec
	Bast #1 Recompletion Upper Cisco Sand	92.0%				<b>3</b>								
	Bast Deep Cambrian Structure/Strawn	100.0%						T						
	Hurricane 6401 Fry and Canyon Reef	100.0%												
	<b>Spitfire</b> Strawn Sand Channel	100.0%											T	
I	<b>El Dorado</b> Cambrian / Ellenburger	100.0%												T
	Mustang 26-01 Fry – Development	100%								T				
	Meteor Cambrian Structure	100%									A			
	Mustang North S63 Fry - Field extension	100%								1773				T
	McLeod 17-03 Cisco Stimulation	100%												
	Bast A #1 Recompletion Upper Cisco Sand													
	Note – All well timing and well interests subject to rig availability, funding and/or farm-out.													
	Drilling Completion & Testing Workover/Re-entry													







## Nolan County Project – 2021



### "Game Changer" potential drilling in May – other material prospects to follow

### Re-entries and Recompletions – cost-effective production boosts

**Identified Opportunities** 

- Bast Field (up to 3 wells)
- Lightning (McLeod 17-03)
- White Hat Ranch (Canyon Reef)

#### Field Extensions – low risk appraisal and development drilling

Locations Identified

- > Up to 6 locations at Mustang
- > At least 1 location at Bast Field (Bast Deep success will add more)

Mustang North (Fry Sand – on trend with Mustang Field)

#### 2021 Exploration Drilling – balancing risk and reward – success in any of these could add up to 50 new locations

Prospects	Identified	and	Ready	To
Drill <sup>1,2</sup>				

- ➤ Bast Deep (Cambrian Four Way dip structure + shallow Strawn Sand)
  - 948 mboe 100% WI Q2 Drill!

Mustang Development Wel

Q3 Drill! 74 mboe 100% WI

Meteor (Cambrian Four Way dip structure)

1,934 mboe 100% WI

**Combined Gross Resource Potential (P50)** 

623 mboe 100% WI

2.731 mboe 100% WI

Spitfire (Strawn Channel Sand)

1,037 mboe 100% WI

Hurricane (Canyon Reef + Fry Sand)

1,358 mboe 100% WI

El Dorado (Cambrian / Ellenburger)

8.7 million boe

Ultimate decision to proceed with drilling subect to prospect meeting requisite financial and technical thresholds. Resource estimates are Gross 'Best Estimates' (P50) – refer to 16 March 2021 ASX Release.

## Nolan County Project – 2021



### **Summary**

Multiple Prospects planned for 2021 Drilling

 Winchester has new prospects defined by both drilling and 3D seismic ready to drill in 2021 with considerable upside and large Working Interest (>75%).

Low to Moderate Risk  Proven petroleum system, multiple reservoir targets in each prospect, well controlled by early drilling.

**Low Cost** 

 Winchester is an established operator with a strong drilling track record. Low drilling and completion costs. Dry Hole drill cost, typically US\$350,000 per location.

**High Return** 

• If drilling is successful, discovery and development delivers a high rate of return expected to be reflected in WEL share price.

Winchester Energy Pumpjack, Workover Rig, Oil being loaded at Arledge 16-02



High Impact Bast Deep Prospect scheduled to be drilled in May 2021

